

GIS 101 Geocoding...



National States Geographic Information Council

Presented by Greg Bunce
GIS Data Coordinator
Utah Geospatial Resource Center

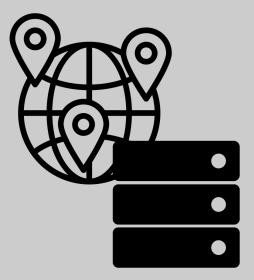


Humans





Machines

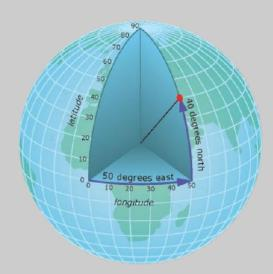




... street address



506 Columbia Street Hood River, Oregon 97031




45.7103734052504, -121.51601801862141



... open location codes

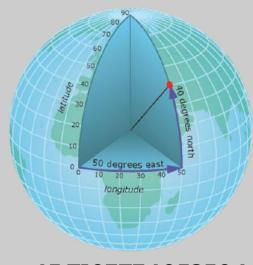


PF6M+5H Hood River, Oregon



broaden.radical.finest






45.7103734052504, -121.51601801862141



San Diego Convention Center111 W Harbor DriveSan Diego, CA 92101





Who geocodes?





Reverse geocoding

going from coordinates to standardized address



I need transportation services from my current location





I'm not sure where I'm located but I need assistance



An abundance of geocoders

this list is by no means inclusive

Census Geocoder

https://geocoding.geo.census.gov/geocoder

ESRI ArcGIS World Geocoding Service

https://developers.arcgis.com/features/geocoding

GeoPy

https://geopy.readthedocs.io

Google Maps Geocoder

https://developers.google.com/maps/documentation/geocoding/overview

HERE Maps

https://developer.here.com/c/geocoding

Mapbox

https://docs.mapbox.com/search-playground/

Nominatim (OpenStreetMap) Geocoder

https://nominatim.org

OpenCage

https://opencagedata.com/

TomTom

https://developer.tomtom.com/products/places-api



Benefits of maintaining your own

Full control to correct, improve, and update the data

To enhance existing IT systems

Promotes collaboration

Wider use of users (not everyone wants points and lines)

Adds accountability to the data

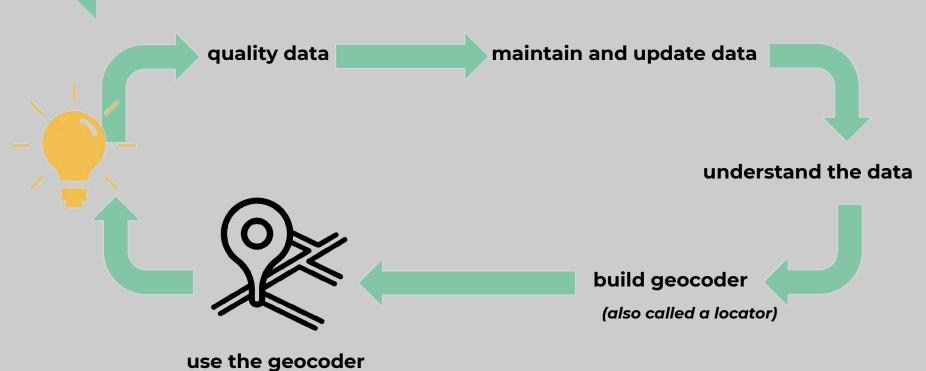
Adds value to your data

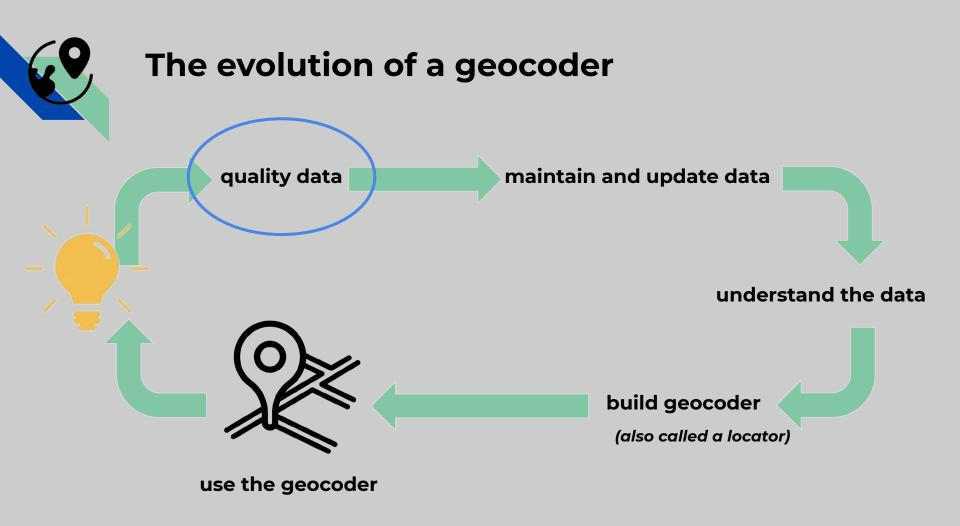
It opens the door on the value of GIS (data visualization)

Potential to generate revenue



The evolution of a geocoder

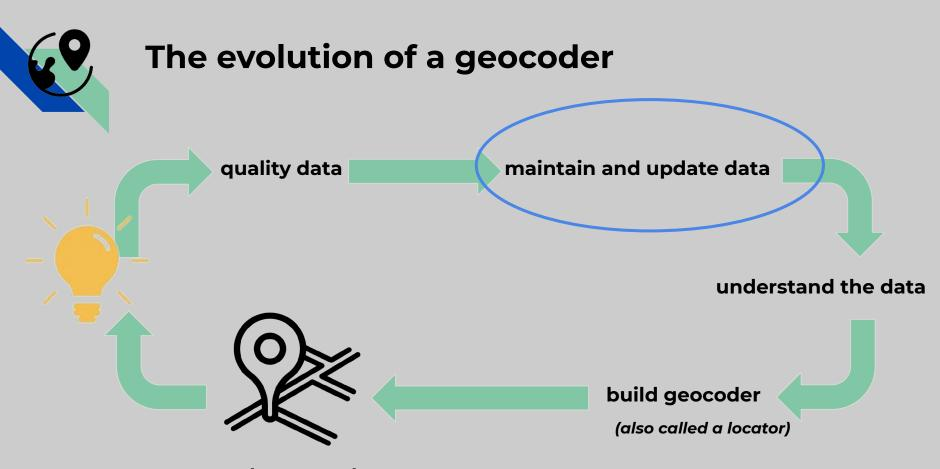






Quality data (authoritative)





use the geocoder

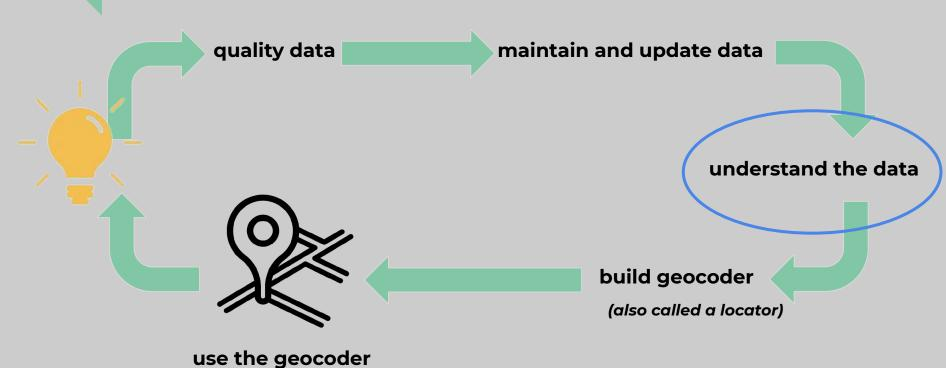


Maintain and update the data





The evolution of a geocoder





Understand the data

Road Centerlines

- Direction of line (geometry)
- Right-Left attributes
 - Parity (odd/even/both)
- Alias names

Address Points

- Place names
- Sub addresses (units, suites)



address grids

ADDR_SYS	L_F_ADD	L_T_ADD	R_F_ADD	R_T_ADD	PREDIR	STREETNAME	STREETTYPE	ALIAS1	ALIAS1TYPE	ALIAS2	ACSALIAS
SALT LAKE CITY	101	159	100	160	South	MARIO CAPECCHI	Drive	MEDICAL	Drive	HIGHWAY 282	1900 E



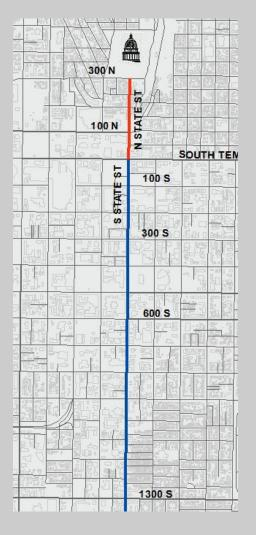
Understand the data

Domains

• St George, St. George, or Saint George?

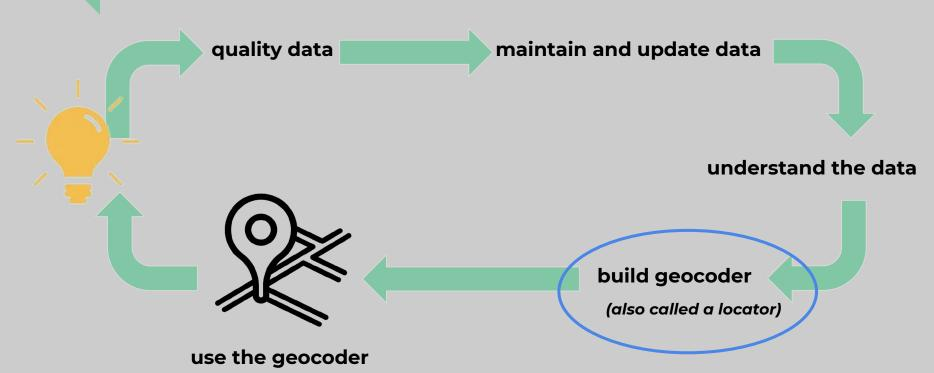
Understand the local vernacular

- Optimize the data via a derived dataset
 - '4500 South' is also known as '45th'
 - '900 E 900 S' is also known as 'nine and nine'
 - Omit predirection for better match scores
 - 'Wasatch Drive' vs 'E Wasatch Drive'
 - Omit road segments with no address ranges
- Enhance the input
 - Switched coordinates on numeric streets
 - '1300 E 1840 S' has to be '1840 S 1300 E'
 - Numeric streets have two directionals
 - 1706 E 1300 S
 - Common misspellings
 - **■** Tooele, Uinta





The evolution of a geocoder





Building a geocoder

Road Centerlines

- geocode offset
 - know the road right of ways and the polygon data

Extent of the data

native coordinate system

Composite geocoders

- Address points
- Road Centerlines

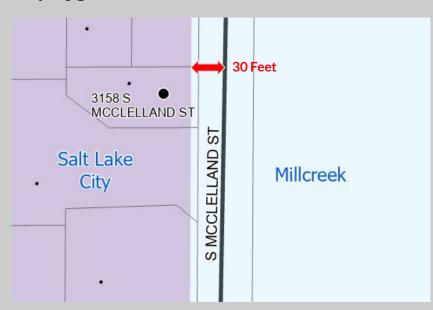
What's the appropriate match score?

Hardware/servers

• In cloud vs on premise

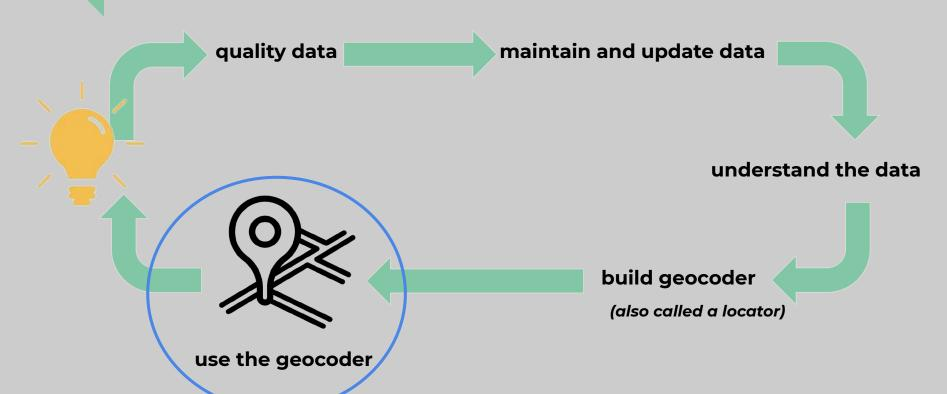
Make it useful

API, desktop version, plug-ins, spreadsheet, etc.





The evolution of a geocoder





Using the geocoder... use cases

enhancing larger IT systems









NSGIC GEO-ENABLED ELECTIONS





road centerlines vs address points

know the geocoder

know the data

Municipal Boundary

Voting Precinct





road centerlines vs address points



know the geocoder

know the data





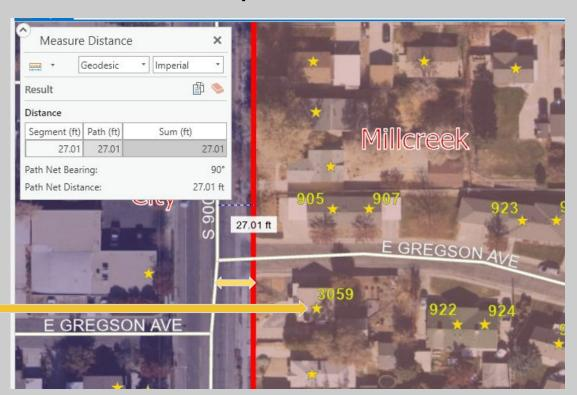


road centerlines vs address points

know the geocoder

know the data


potential for wrong ballot





reverse geocoding






from coordinates to standardized address



reverse geocoding





from coordinates to standardized address

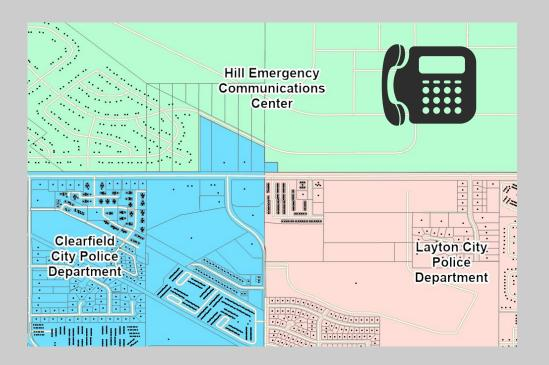



routing calls to the correct dispatch center (PSAP)

NEXT GENERATION 9-1-1

GIS is the backbone of NG911 call routing

location, location.







Quality data 🛟

Geocoding helps improve the data

Geocoding enables quality checks

- Batch geocodes
- Match scores
- Fishbone analysis





Image: Michael Baker Datamark and 1Spatial

Encourages greater communication with the data stewards

• Everyone has vested interest in a reliable geocoder



Geocoding... a universal function

- We all speak the language of geocoding
 - Humans and IT system alike
- Accurate, authoritative data is invaluable
- It's the gateway to GIS
- Location services power our world





gbunce@utah.gov

www.linkedin.com/in/gregbunce